

NEW RECOVERY – ROAD SECTOR

NATIONAL ROAD NETWORK OF MONGOLIA



VISION — 2050 within the framework 16060 km roads



















NEW RECOVERY POLICY - PORT RECOVERY within the framework 2966.5 km roads














ALTANBULAG - ULAANBAATAR - ZAMIIN-UUD DIRECTION TRANSIT ROAD PROJECT

Darkhan-Altanbulag road expansion project to expand four lanes of existing road /new/

Road length: 113.0 km

Road beginning point: The intersection with the flood dam on

the north side of Darkhan City

Road ending point: Altanbulag border port

Bridge planned point: Total of 20 bridges, 2 planned tunnels
Estimated cost of road construction: 593.4 billion MNT

Nalaikh-Tuv aimag road expansion project to expand four lanes of existing road /new/

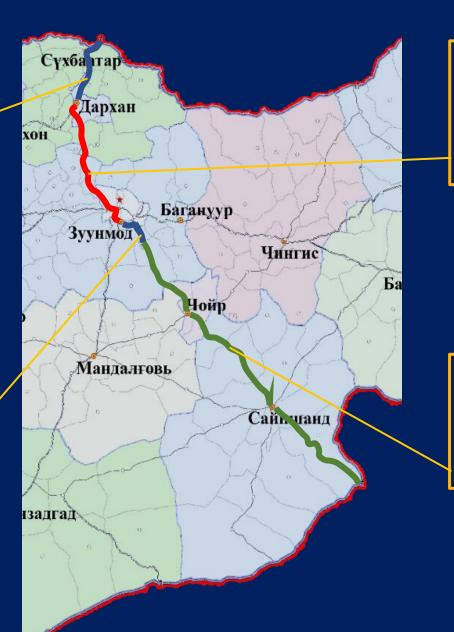
Road length: 58.0 κm

Road beginning point: The roundabout intersection of Nalaikh

Road ending point: Bayan Soum

Bridge planned point: Total of 20 bridges, 2 planned tunnels

Estimated cost of road construction: 208 billion MNT



Ulaanbaatar-Darkhan road expansion project 204 km /implementing/

Road length: 204 км

Road beginning point: The roundabout West province **Road ending point:** The roundabout intersection of Darkhan

Estimated cost of road construction: 720 billion MNT

Financial resources: ABD, EBRD

Implementation: ADB – 80%, EBRD – 54%

Tov aimag-Zamiin-Uud road expansion project to expand four lanes of existing road 570 km /new/

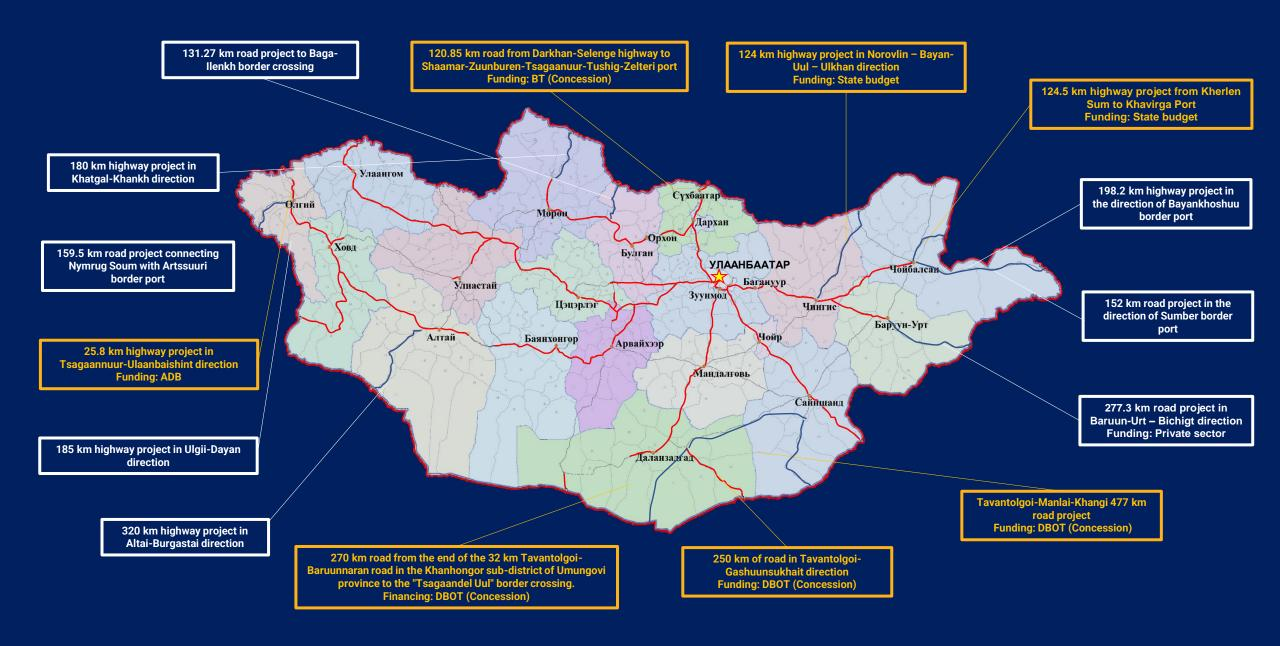
Road length: 570.0 km

Road beginning point: Bayan Soum
Road ending point: Zamiin-Uud border port

Estimated cost of road construction: 2,100 billion MNT

/approximately/

NEW RECOVERY POLICY- ROAD PROJECTS INCLUDED IN PORT RECOVERY



ULAANBAATAR - "SHINE KHARKHORUM" DIRECTION HIGHWAY

VERSION I

EXPANDING OF EXISTING CLASS II HIGHWAY TO CLASS I IN KHARKHORUM DIRECTION

• Length	302 KIII
Classification	1B
Number of lanes	4
• Bandwidth	22 – 23 m
Estimated speed	(80-100) кm/h
Transit settlement	Lun, Erdenesant,
	Elsentasarkhai
• Investment	591 million USD
Financial resource	Loan concession



VERSION II

EXPANDING OF EXISTING OGII NUUR DIRECTION CLASS II HIGHWAY TO CLASS I (ALONG WITH OGII NUUR-KHARKHORUM DIRECTION HIGHWAY)

• Length	382 кm
Classification	1B
Number of lanes	4
Bandwidth	22 – 23м
Estimated speed	(80-100) кm/h
Transit settlement	Lun, Dashinchilen
• Investment	623 million USD
Financial resource	Loan, concession

Completed work: The technical and economic basis and detailed design of the 101.7 km highway in the Ulaanbaatar - Lun direction and the 327-meter-long bridge over the Lun - Tuul River were resolved.

HIGHWAY CONNECTING TUUL HIGHWAY TO INTERNATIONAL AIRPOT HIGHWAY

800-meter-long bridge structural



19,800 cars will pass through the new bridge /daily average/

NAADAMCHID HIGHWAY

39,100 to 31,650 for passenger cars on the 1st lane of the highway



Road traffic /VCR/ 2.2 to 1.74



HIGHWAY CONNECTING TUUL HIGHWAY TO INTERNATIONAL AIRPOT HIGHWAY

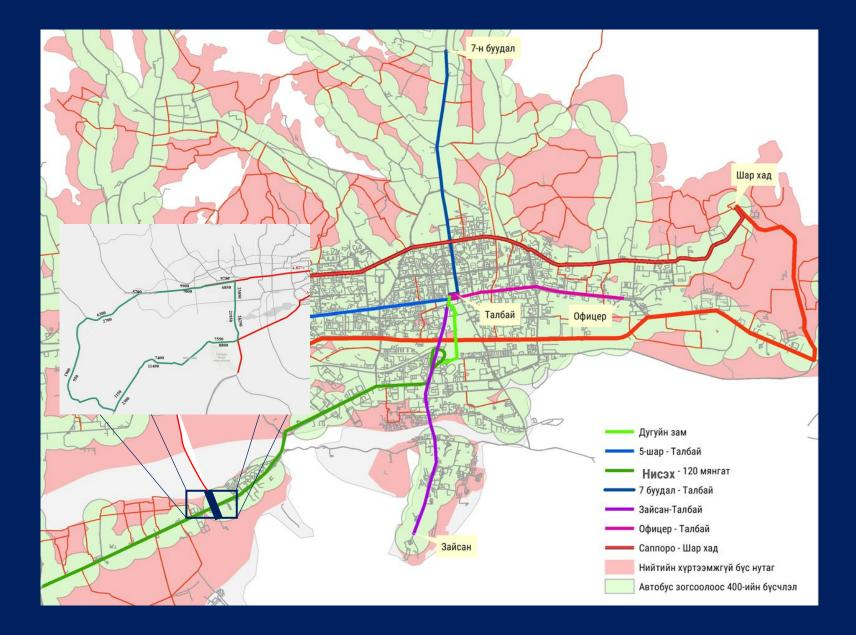
29,600 to 22,050 for passenger cars on the 1st lane of the highway



Road traffic /VCR/ 1.7 to 1.34

21.2%

PROJECT OF HIGHWAY CONNECTING TUUL HIGHWAY TO INTERNATIONAL AIRPORT HIGHWAY (800 L/M BRIDGE OVER NAADAMCHID HIGHWAY)



PROJECT OF HIGHWAY CONNECTING TUUL HIGHWAY TO INTERNATIONAL AIRPORT HIGHWAY (800 L/M BRIDGE OVER NAADAMCHID HIGHWAY)









"TUUL RECOVERY" PROJECT, TUUL HIGHWAY

Road beginning point: 1.6 km away from the Bayanzurkh entrance gate in the direction of Nalaikh

Road ending point: The roundabout intersection of Darkhan-Emeelt

Road length: 35 km

Transit settlement: Tuul River, Marshall Bridge, Zaisan Bridge, Yaarmag Bridge, Selbe River, and railway

Roundabout: Multi-level intersection - at 4 points, roundabout - at 1 point

Bridge: 1040 l/m reinforced concrete bridge in 12 positions

Tunnel: Road tunnel (railway bridge) - 30 l/m, and 34 l/m tunnel, Railway tunnel - 3 pairs 150 l/m,

Flood dam: 30.5 km

The beginning point starts from the Bayanzurkh entrance gate, which is the eastern point of Ulaanbaatar city center, and reaches the intersection of the roads going north and west from the city, which is the western end of Ulaanbaatar city center.



"TUUL RECOVERY" PROJECT, TUUL HIGHWAY







